

1 MEDIA CROSSWAYS | WOODBURY, NEW YORK 104,544 SF REMAINING DIVISIONS 35,000 SF | 50,000 SF | 65,000 SF





ROCKEFELLER GROUP

SITE PLAN

0.80 MILES

TO EXIT 44

495



Building Specifications

Available Size: 104,544 SF See division plans (Page 3) Office Space: Up to 30% Acreage: ± 9.00 Acres Loading: 27 Docks, 1 Drive-In Trailer Parking: 18 Car Parking: 117 spaces + 43 landbanked Clear Height: 36' Column spacing: 54' x 50' Sprinklers: ESFR Speed Bays: 54' x 60' IDA PILOT Taxes: \$3.16 PSF '24/'25

Outdoor storage of *registered* commercial vehicles is a permitted principal use in the LI District. Section 246-7.7

DIVISION OPTIONS

OPTION 1

Tenant A: 52,998 SF 13 Loading Docks 1 Drive-In

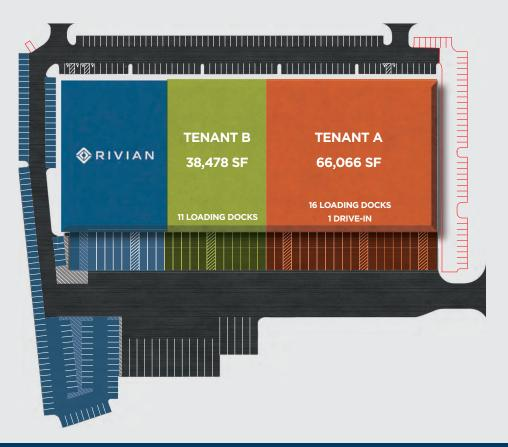
Tenant B: 51,546 SF 14 Loading Docks

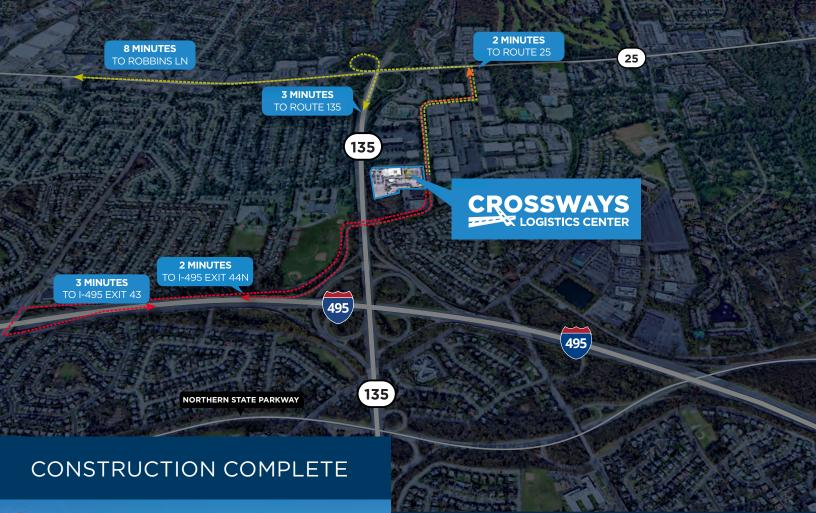


Tenant A: 66,066 SF 16 Loading Docks 1 Drive-In

Tenant B: 38,478 SF 11 Loading Docks



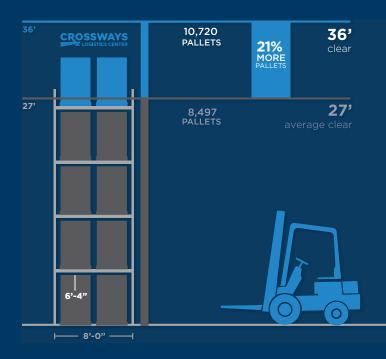






PALLET RACKING CAPACITY

36' Clear vs. 27' Clear



EXCELLENT HIGHWAY CONNECTIVITY

At the crossroads of I-495 and Route 135, this property location in Woodbury, NY benefits from close proximity to the New Jersey and New York markets.

Throgs Neck Bridge	19.6 mi
LaGuardia Airport	23 mi
JFK Airport	25.4 mi
George Washington Bridge	28.9 mi
Queens Midtown Tunnel	29.3 mi
Lincoln Tunnel	33.3 mi
Verrazano-Narrows Bridge	38.6 mi
Port Newark/Elizabeth	44.7 mi





CROSSWAYSLOGISTICSCENTER.COM

CONTACT US

FOR MORE INFORMATION

Frank Frizalone, SIOR

Executive Managing Director +1 631 425 1242 frank.frizalone@cushwake.com

Nicholas Gallipoli

Managing Director +1 631 926 2868 nicholas.gallipoli@cushwake.com

Mindy Lissner, SIOR Vice Chair +1 732 261 6319 mindy.lissner@cushwake.com

Thomas DeLuca

Managing Director +1 631 425 1237 thomas.deluca@cushwake.com

John Giannuzzi

Senior Associate +1 631 425 1228 john.giannuzzi@cushwake.com

Bill Waxman, SIOR Vice Chair +1 201 394 9989 bill.waxman@cushwake.com

ROCKEFELLER GROUP



©2022 Cushman & Wakefield. All rights reserved. The information contained in this communication is strictly confidential. This information has been obtained from sources believed to be reliable but has not been verified. NO WARRANTY OR REPRESENTATION, EXPRESS OR IMPLIED, IS MADE AS TO THE CONDITION OF THE PROPERTY (OR PROPERTIES) REFERENCED HEREIN OR AS TO THE ACCURACY OR COMPLETENESS OF THE INFORMATION CONTAINED HEREIN, AND SAME IS SUBMIT-TED SUBJECT TO ERRORS, OMISSIONS, CHANGE OF PRICE, RENTAL OR OTHER CONDITIONS, WITHDRAWAL WITHOUT NOTICE, AND TO ANY SPECIAL LISTING CONDITIONS IMPOSED BY THE PROPERTY OWNER(S). ANY PROJECTIONS, OPINIONS OR ESTIMATES ARE SUBJECT TO UNCERTAINTY AND DO NOT SIGNIFY CURRENT OR FUTURE PROPERTY PERFORMANCE.

