

HIGH QUALITY PRECAST BUILDING WITH ± 0.80 ACRES OF EXTRA LAND





ASKING RATE \$20.50 PSF

SHORT TERM DEALS WILL BE CONSIDERED

31,374 SF

TOTAL BUILDING SIZE

22'

CLEAR HEIGHT

1,000 AMPS, 600 VOLTS

POWER

3,950 SF

OFFICE SIZE

M3A (OUTSIDE STORAGE)

ZONING

± 2.34 ACRES

TOTAL SITE SIZE

2 TRUCK LEVEL, 1 DRIVE IN

SHIPPING

NEAR HWY 407 & 410

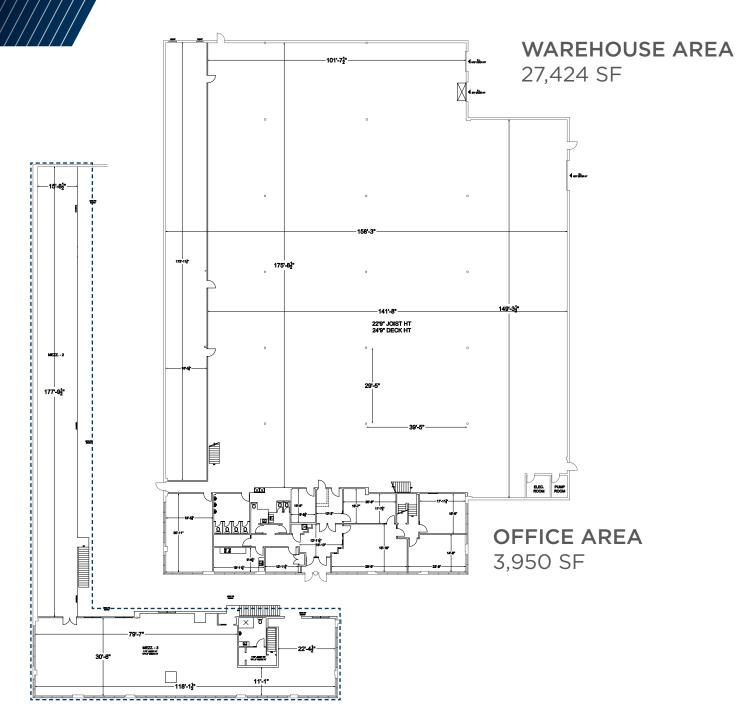
ACCESSIBILITY

FEATURES

- Well maintained industrial freestanding building with great curb appeal
- Zoning permits outside storage
- ± 0.8 Acres of yard, to be scraped & gravelled
- Heavy power 1,000 Amps
- 7,109 SF of bonus free mezzanine space (not included in total SF)
- Minutes to Hwy 407, 410 & 427
- Great access to public transit & amenities
- Flexible lease terms (1+ year deals considered)

PROPERTY FLOORPLAN

MEZZANINE AREA 7,109 SF (not included in total SF)



PROPERTY PHOTOGRAPHY





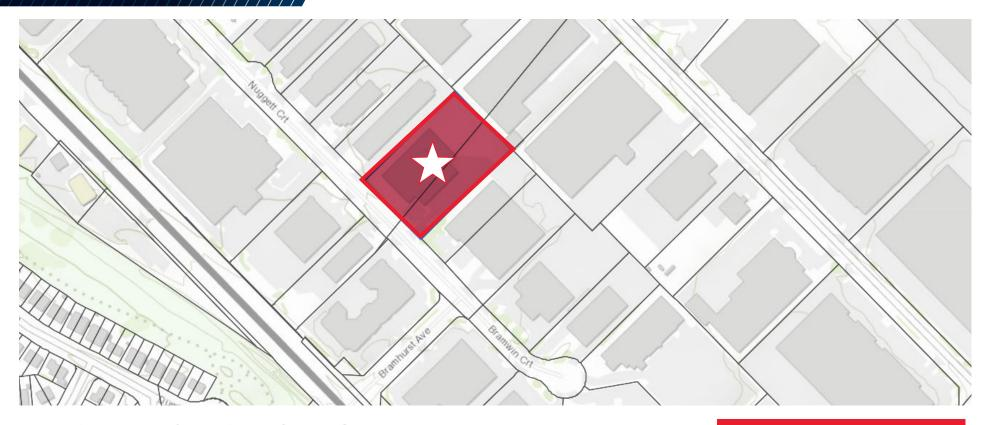








PROPERTY ZONING



M3A - INDUSTRIAL ZONING

CLICK HERE FOR MORE INFORMATION

PERMITTED USES

- Manufacturing, cleaning, packaging, processing, repairing, or assembly of goods, foods or materials within an enclosed building, but excluding a motor vehicle repair shop and a motor vehicle body shop as a principal or accessory use
- Uses involving the storage of goods and materials
- · Printing establishment
- Warehouse
- Parking lot
- Non-hazardous Solid Waste Processing Use,

Non-hazardous Solid, Waste Transfer Use, Power Generation (Fuel Combustion) Use, or Hazardous Waste Transfer Use for Hazardous Waste Chemicals or Manufacturing Intermediaries or Medical, Veterinary or Pathological Waste, or Mechanical Sterilization

 Hazardous waste processing use for harzardous waste chemicals or manufacturing intermediaries or medical

- Thermal degradation use
- · Radio or television broadcasting
- Recreational facility or structure
- · Community club
- Animal hospital
- Place of worship
- Associated educational use
- Associated office
- Retail outlet

AMENITIES MAP

Drive Times



14.4 KM / 14 MINS TO TORONTO AIRPORT



2.9 KM / 7 MINS TO BRAMALEA GO



6.2 KM / 11 MINS TO MALTON GO



9.9 KM / 13 MINS TO HIGHWAY 410



11.4 KM / 14 MINS TO HIGHWAY 403



3.5 KM / 6 MINS TO HIGHWAY 407

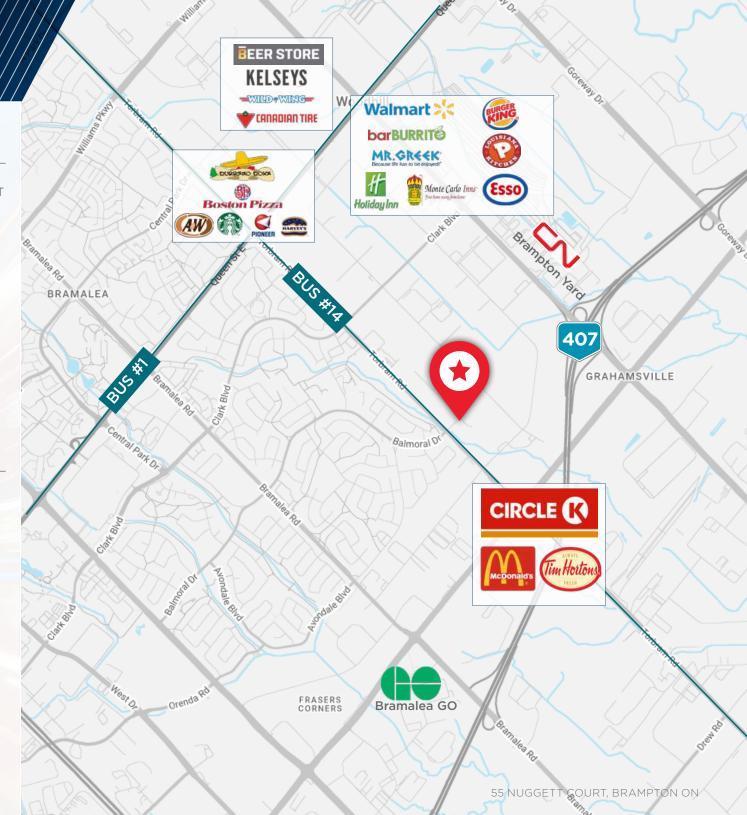


9.2 KM / 15 MINS TO HIGHWAY 427

Nearby Transit



Queen Street E - Bus 1 Tobram Road - Bus 14







©2024 Cushman & Wakefield. All rights reserved. The material in this presentation has been prepared solely for information purposes, and is strictly confidential. Any disclosure, use, copying or circulation of this presentation (or the information contained within it) is strictly prohibited, unless you have obtained Cushman & Wakefield's prior written consent. The views expressed in this presentation are the views of the author and do not necessarily reflect the views of Cushman & Wakefield. Neither this presentation nor any part of it shall form the basis of, or be relied upon in connection with any offer, or act as an inducement to enter into any contract or commitment whatsoever. NO REPRESENTATION OR WARRANTY IS GIVEN, EXPRESS OR IMPLIED, AS TO THE ACCURACY OF THE INFORMATION CONTAINED WITHIN THIS PRESENTATION, AND CUSHMAN & WAKEFIELD IS UNDER NO OBLIGATION TO SUBSEQUENTLY CORRECT IT IN THE EVENT OF ERRORS.